
Earth Observation solutions for sustainable development: hands-on e-shape climate services

7 June 2022 9:00 – 16:00 CET ITU Suleyman Demirel Cultural Center Istanbul







EuroGEO Showcases: Applications Powered by Europe

www.e-shape.eu





Mission



P

e-shape

Eurisy has been mandated by its Members to create networks to bridge space and society.

Approach





Raise awareness of satellite applications to help professional communities in many sectors: from transport to risk management, from habitat protection to energy, from climate change to the IoT.



Matchmaker -> CONNECT



Support potential end users of satellite applications by leveraging its vast network among space and non-space communities; understanding patterns and links and/or creating them for mutual benefits.





Provide feedback to decision-makers on possible measures to overcome obstacles in diffusing spacederived innovation in society.


Why Space Applications?

Climate change

Increase of world population

Water scarcity

Food security



Habitat and biodiversity loss

Ocean conservation

Sustainable industrial development

Global Health



Welcome to Europe's largest repository of success stories on operational satellite applications

Eurisy strives to promote the use of satellite solutions for the benefit of professional communities in numerous sectors. Eurisy does this through a unique bottom-up approach, putting at the centre the end users, understanding their needs and challenges, providing relevant for a to share experiences and expertise by tapping into its repository of success stories. Pioneering public authorities, agencies and SMEs from across Europe share their hands-on experience, to inspire their peers to follow suit. It is not about the technology; it is about how end users make it work for them. Over the years this work has resulted in Europe's largest database of users' testimonials on operational satellite services: Send us your success story! Do you use any satellite applications in your daily job, or know someone who does? Let us know and we may feature it on our website! →

The Success Stories aim at addressing communities outside the space sector and offer them the opportunity to express their needs and to present their challenges.

The objective is to favour the integration of satellitebased solutions in their workflow. Communication and digital
society>Energy, infrastructure and
utilities>Environment, climate and health>Maritime>Risk management and
emergencies>Smart cities>Tourism, culture and leisure>Transport and logistics>

Mentenegro

service providers and end users.

Montenegro: Protecting marine habitats thanks to a map based on satellite information

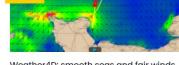


Lazio Region: supporting coastal zone management with geo-information services



Finland: All-year-round open ports due to efficient ice-breaking services





Weather4D: smooth seas and fair winds ahead with satellite technology



? e-shape

48 months | 54 partners | EU contribution 15M €




Foster the development of valuable Earth Observation services with and for the users

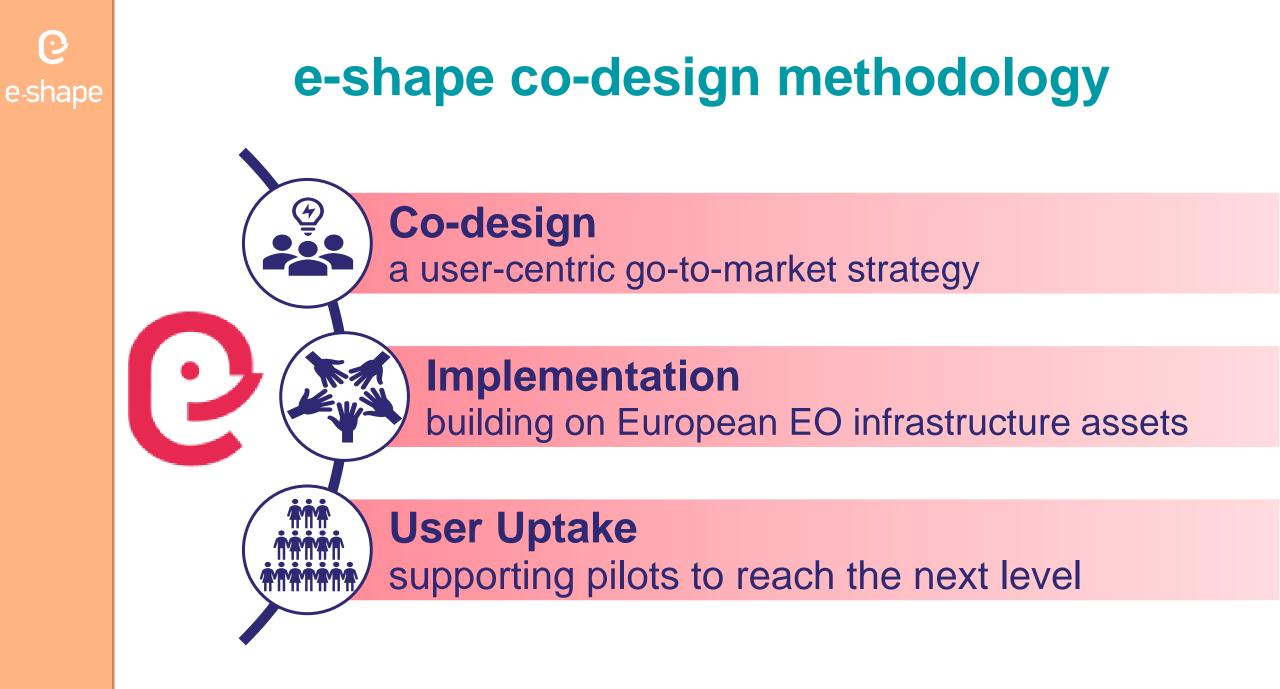
e-shape

EuroGEOSS Showcases: Applications Powered by Europe



European Commission Horizon 2020 European Union funding for Research & Innovation





Thank you!

e-shape



www.e-shape.eu