



Presented by: Mercedes Reche (Mercedes.reche@pildo.com) **Date:** February 26th, 2025



Bringing technology into air and maritime operations

Creating services for the aeronautical and maritime industry through satellite technology

Developing software and hardware to improve navigation and airspace management



Galileo SAR service

- Galileo SAR launched on 15 December 2016 (initial services):
 - Reduces the time it takes to detect emergency distress beacon signals from up to three hours to just ten minutes.
 - Since the locations of the beacons are also determined more accurately, people in distress can be rescued more quickly.
- Galileo RLS declared opeational on 21 January 2020: automatic acknowledgment message
 - Provides the end-user of a distress beacon with a confirmation of the detection of the alert and of the determination of its location by the Cospas-Sarsat system.
- Under development:
 - Remote Link activation
 - Two Way communication
 - Distress Position Sharing
 - Emergency Warning Service
- Beacons:
 - ELT aviation
 - EPIRB maritime
 - PLB terrestrial





Aviation



Galileo SAR for aviation

- GADSS (Global Aeronautic Distress and Safety System) was developed by ICAO as a consequence of the tragedies of Air France 447 and Malaysia airlines 370 in order to enhance the effectiveness of the current alerting of search and rescue services.
- High level GADSS objectives:
 - Ensure timely detection of aircraft in distress (to timely initiate SAR actions)
 - Ensure tracking of aircraft in distress and timely and accurate location of end of flight (to accurately direct SAR actions)
 - Enable efficient and effective SAR operations
 - Ensure timely retrieval of Flight Recorder Data

The Cospas-Sarsat MEOSAR System: A Solution to Support ICAO GADSS Autonomous Distress Tracking Recommendation



https://insidegnss.com/the-cospas-sarsat-meosar-system/



MERCCURY: Distress management SW

	sealing fraing						
	A	Created in Steam of A	amara 335	Laterape want		>>> creation	
274 101	instances 1	Max emetadori	incase magazy	+104	frame or, bioscagate-	San Arrestore	American
	erestanterin (Harry Marriedan					
					Example Hes ID COPEDITIONSCO Type		
	MENRACIA CON			100000	Residence on the second second		-
	and the second s	••••			-	nem r	
	side and				Tables and the second		
	1000				and a failed at the same source of the best		
	particular in the local data				and and the second second		



Distress management software

Improve communication among SAR actors

Reduce time of response

Receives distress alert from MCC (SIT 185) or LADR

Acoustic alert

Automatic decodification of beacon ID

Locates alert signals in a map

Read pilot's and vehicle information from a beacon registration database

Automatic download of flight plan of the A/C in distress

Automatic generation of Cospas/Sarsat report



MERCCURY was developed in close collaboration with Spanish Air Forces (Spanish RCC) and with Spanish Maritime rescue center (SASEMAR)



Galileo SAR flight tests

September 2019 - Simulation of flight accidents with a Cessna and a Robinson44 helicopter to test:

- Automatic trigger of the SGB due to violent shock in the air
- Abnormal descent rate due to, e.g. pilot faints
- Automatic acknowledgment message reception
- Remote activation of the beacon from ground (RLM)
- Merccury alerts and flight plans reception for every distress

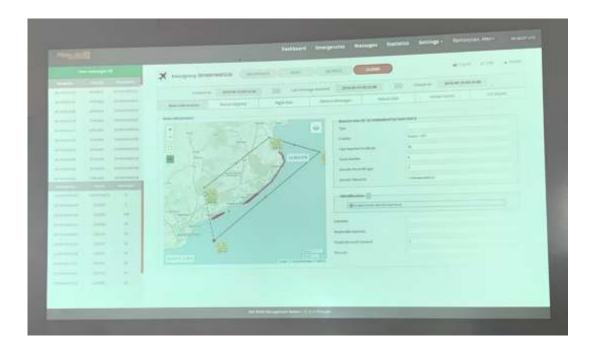








Live demonstrations conclusions



- Good alert signal reception onground
- Rescue entities attending the campaign were glad to see such new solutions
- Rescue entities remarked the importance of:
 - improving the management of the distress alerts
 - reducing their workload in distress events
 - Improving the access to data from the aircraft in distress







Maritime



From aviation to maritime domain

Galileo SAR Return Link Services

Automatic Acknowledgement – to

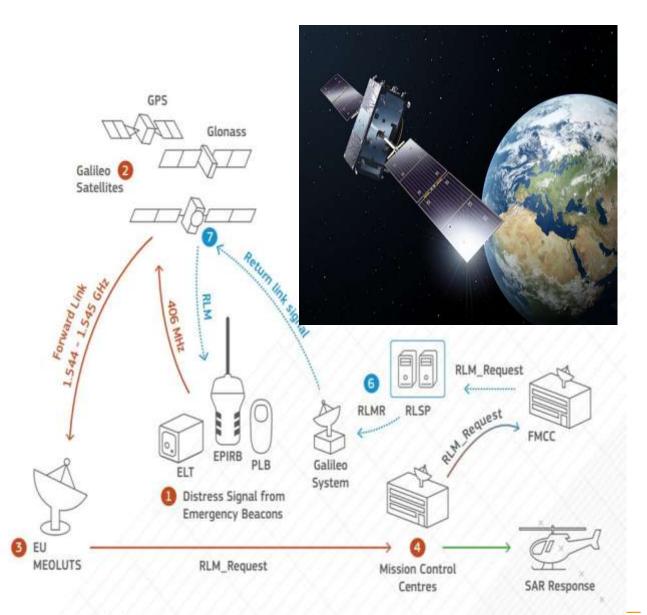
provide an automatic acknowledgement to the beacon

Two-Way Communication – to allow the SAR forces and the beacon user to exchange messages

Distress Position Sharing – to inform GNSS handheld or manned devices about nearby activated distress beacons

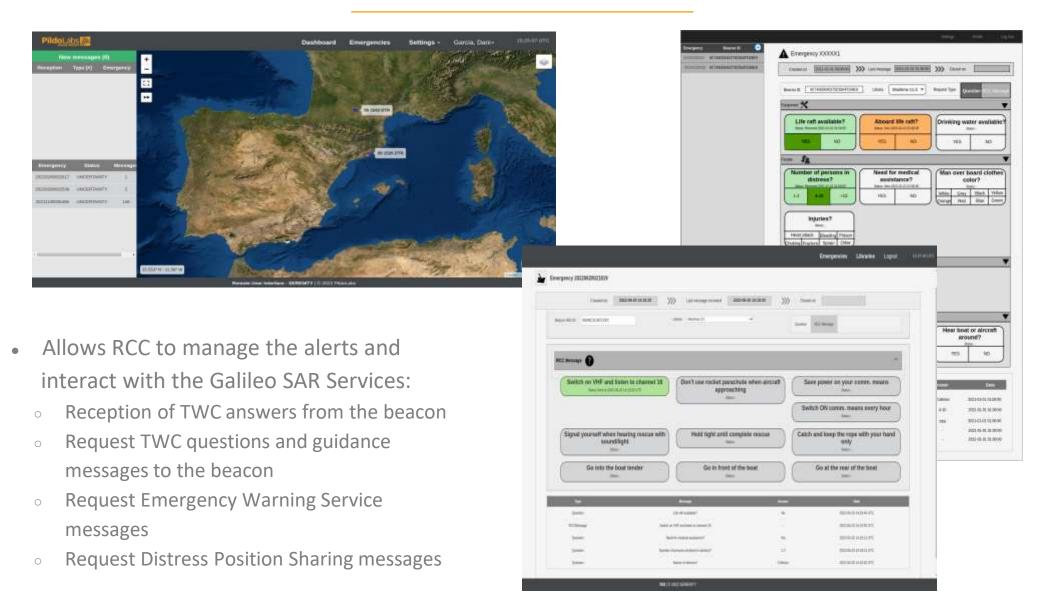
Beacon Command Service –

to remotely activate/deactivate activate and deactivate distress beacons





Merccury upgraded with additional Galileo SAR services





Maritime demonstrations (Gambas project)







Demonstration in Tarragona with SASEMAR

14 November 2023

Scenarios Tested:

- Distress at sea TWC & DPS
- Emergency Warning Service
- Illegal Activities Illegal Trade

Route performed:

• Sant Carles de la Ràpita to Tarragona (Spain)

Involved actors:

- SASEMAR operators at Tarragona MRCC, operating the Emergency Management Platform
- SASEMAR's SAR MESANA vessel

Feedback:

- Useful feedback coming from real RCC operators from SASEMAR
- TWC service useful, but latency should be as short as possible in a real scenario
- TWC questions and answers should be updated to completely fulfill the RCC operators' real needs











Bac de Roda 120, 08019 Barcelona, Spain contact@pildo.com +34 931828840 www.pildo.com